PROJECTS AT

hiranandani fortune city panvel, navi mumbai



INFRASTRUCTURE - AMENITIES - LOCATION

PROJECTS AT

hiranandani fortune city panvel, navi mumbai

Our location

PANVEL—THE EPICENTRE OF THE NEW CENTURY.

The fastest-growing corridor of MMR with 45,000+ crore" of infrastructure planned around it.

Connectivity:



Navi Mumbai International Airport (NMIA) -First phase to be operational by 2021; giving rise to NAINA (Navi Mumbai Airport Influenced Notified Area), directly managed by CIDCO



Mumbai Trans Harbour Link (Nhava Sheva link) -Touted as the longest sea link; expected to be completed by Sep 2022



Proposed 55 Km elevated line reducing travel time from CST to Panvel to less than 1 hour



10-minute from Shedung exit on the Mumbai-Pune Expressway



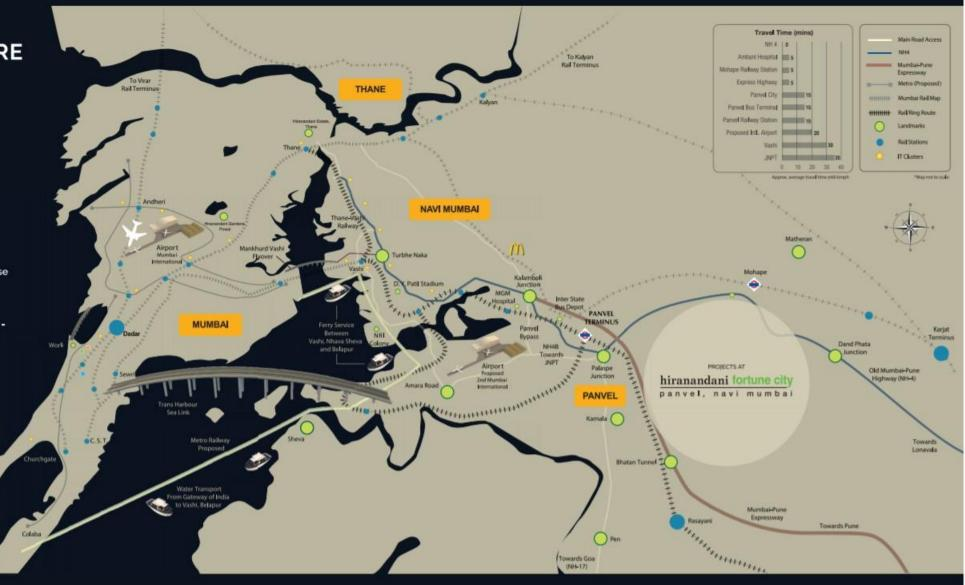
25 minute to Vashi



Suburban train co Suburban train connectivity



Plethora of nearby Educational Institutes, Hospitals. Retail & Entertainment Avenues



Key Distances

- Located of the old Mumbai-Pune Highway, a 6km drive from Palaspe Phata
- A 15 minutes drive from Panvel Station
- A 20 minutes drive from Kharghar via the Expressway. Take the Shedung exit
- A 20 minutes drive from the upcoming international airport
- 3 Kms from the new upcoming stations of Mohope and Chouwk

Other Social Infrastructure - School

Hiranandani Trust School

St. Wilfred's School

St. Wilfred's College of Arts,

Commerce & Science

Pillai HOCL Educational Campus

St. Xavier's English High School

Swami Vivekanand Societies School

Amity University, Panvel

DAV Public School

New Horizon Public School

Mahatma International School

Kendriya Vidyalaya

Ryan International High School

Prudence International School

- 0 mins

- 7 mins

- 7 mins

- 10 mins

- 13 mins

- 15 mins

- 18 mins

- 20 mins



Other Social Infrastructure - Hospital

Niramay Hospital

Ashtavinayak Hospital

Good Health Hospital

Kalpataru Mother and Child Hospital

Lifeline Hospital

Terna Group Of Hospitals

MGM Hospital, Kalamboli Junction

- 10 mins

- 10 mins

- 11 mins

- 13 mins

- 15 mins

- 20 mins

- 25 mins



Other Social Infrastructure - Restaurants/Malls

Hotel Saheb

Hotel Purva

McDonald's

D-Mart

Orion Mall

Little World Mall

Hotel Navratna

Royal Rasoi Restaurant

Prime Mall

Seawoods Grand Central Mall

Inorbit Mall

- 10 mins
- 14 mins
- 23 mins
- 27 mins
- 27 mins
- 28 mins
- 30 mins
- 30 mins
- 32 mins
- 38 mins
- 42 mins



Other Social Infrastructure - Banks

HDFC Bank

Bank Of India

IDBI Bank

Bank Of Maharashtra

AXIS Bank

ICICI Bank

Union Bank Of India

- 9 mins

- 12 mins

- 12 mins

- 22 mins

- 27 mins

- 28 mins

- 29 mins



PROIECTS AT

hiranandani fortune city
panvel, navi mumbai

Strategic Growth Zone

Civic infrastructure under development

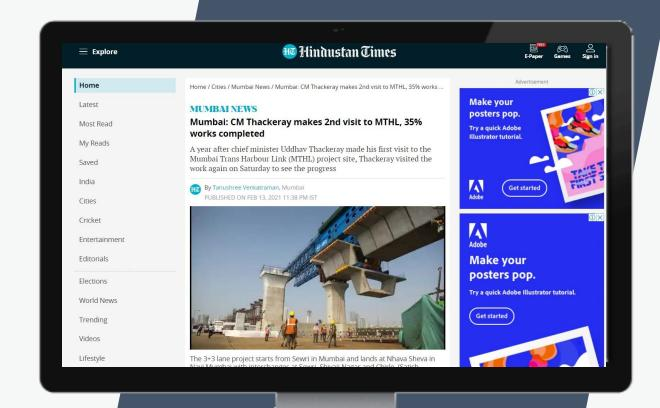


MTHL, 35% works completed

A year after chief minister Uddhav Thackeray made his first visit to the Mumbai Trans Harbour Link (MTHL) project site, Thackeray visited the work again on Saturday to see the progress

Source:

https://www.hindustantimes.com/cities/mumbai-news/mumbai-cm-thackeray-makes-2nd-visit-to-mthl-35-works-completed-101613239714160.html



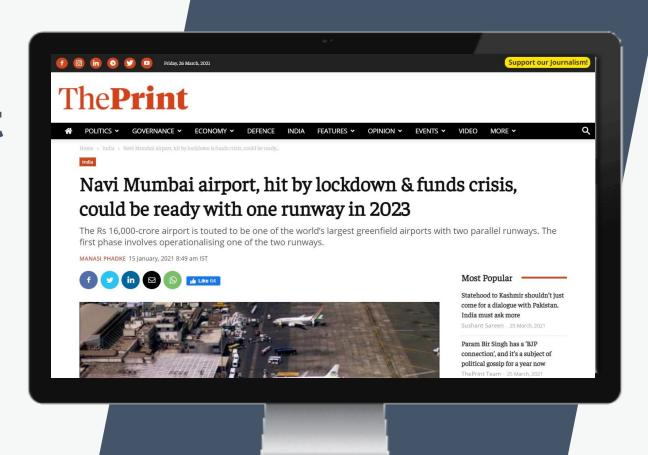


The Navi Mumbai International Airport

The Rs 16,000-crore airport is touted to be one of the world's largest greenfield airports with two parallel runways. The first phase involves operationalising one of the two runways.

Source:

https://theprint.in/india/navi-mumbai-airport-hit-by-lockdown-funds-crisis-could-be-ready-with-one-runway-in-2023/585648/



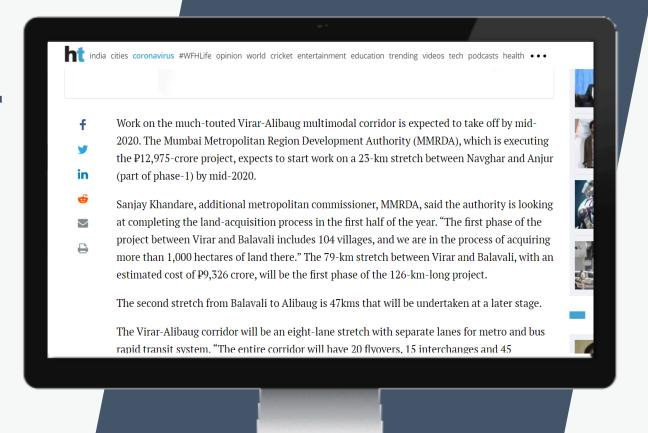


The Virar-Alibaug Multi-Modal Corridor

The Virar-Alibaug Multimodal Corridor (VAMC) work to is expected to commence by mid 2020. The Virar-Alibaug corridor will be an eight-lane stretch with separate lanes for metro and bus rapid transit system.

Source:

https://www.hindustantimes.com/mumbainews/virar-alibaug-corridor-work-to-take-off-by-mid-2020/story-CiMvNEvjcJMN4cQ4t7ZnaJ.html

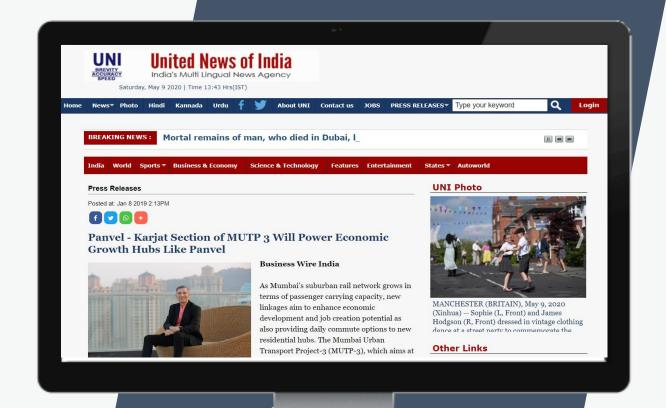


Double lining of the Panvel-Karjat Corridor

The advantage of the Karjat - Panvel section goes beyond just a shorter rail linkage between Mumbai and Pune. It will create a huge suburban section which will support new residential hubs.

Source:

http://www.uniindia.com/panvel-karjat-section-of-mutp-3-will-power-economic-growth-hubs-like-panvel/press-releases/news/1461559.html



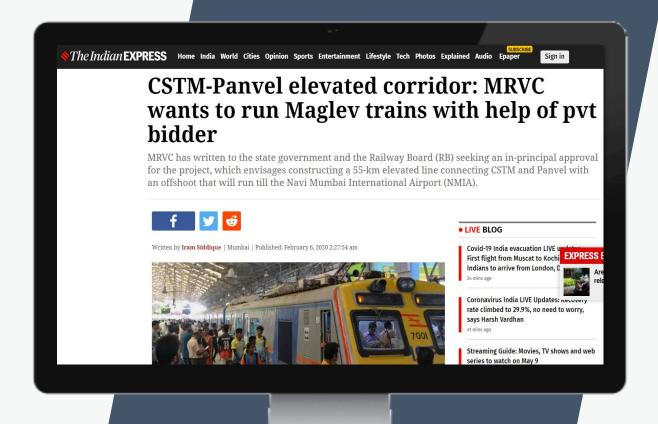


CSTM-Panvel Elevated Corridor

MRVC has written to the state government and the Railway Board (RB) seeking an in-principal approval for the project, which envisages constructing a 55-km elevated line connecting CSTM and Panvel with an offshoot that will run till the Navi Mumbai International Airport (NMIA).

Source:

https://indianexpress.com/article/cities/mumbai/cst m-panvel-elevated-corridor-mrvc-wants-to-runmaglev-trains-with-help-of-pvt-bidder-6253227/





Sion-Panvel Highway Widening

In a bid to decongest the Sion-Panvel Highway, the Maharashtra State Road Development Corporation has chalked out a plan to develop a six-lane elevated road between Kharghar and Turbhe in Navi Mumbai.

Source:

https://www.nbmcw.com/news/41536-msrdcpushes-1-222-cr-sion-panvel-highway-widening.html





Which further re-affirms our belief...

Where we go, cities follow...



The said project is mortgaged with Axis Trustee Services Ltd. and financed by State Bank of India, PNB Housing Finance Ltd. and Axis Bank. NOC shall be provided on demand from the lenders. The project has been registered via MahaRERA registration number: Artemis: P52000001381, Flora: P52000001514, Hera: P52000001513, Orion: P52000002990, Selene: P52000002730, Venus: P52000001518, Vesta: P52000001078, Zeus: P52000001064 and is available on the website https://maharera.mahaonline.gov.in under registered projects.